

SDP Progressive Dinner Run 2009







Saturday, July 25th

The starting point will be appetizers at Dave Briggs' home in Ramona

**16618 Daza Dr
Ramona, CA 92065**

Start Time: 2:00

Head out to Ramona on 67 East and when you get to Dye Road, turn right. Then, use the following directions:

1. Head **southeast** on **Dye Rd** toward **Cecelia Jo Rd**  1.7 mi
2. Slight **left** at **Ramona St**  0.4 mi
3. Slight **right** at **Warnock Dr**  0.8 mi
4. Turn **right** at **San Vicente Rd**  4.8 mi
5. Turn **left** at **Ramona Oaks Rd**  0.9 mi
6. Turn **left** at **Daza Dr**  0.7 mi

SDP Progressive Dinner Run 2009

Saturday, July 25th

We will depart from the Briggs residence at around 4:30, and head for Poway, and our dinner stop, Mike and Peggy Lewis' place. We should arrive at approximately 5:30 **NOTE: There is a gated/guarded entrance, but the guard will be forewarned and should wave you in.**

18781 Heritage Dr Poway, CA 92064

From the Briggs place, use these directions:

1. Head **southeast** on **Daza Dr** toward **Dartolo Rd** 0.6 mi
2. Turn **right** at **Ramona Oaks Rd** 0.9 mi
3. Turn **right** at **San Vicente Rd** 4.8 mi
4. Turn **left** at **Warnock Dr** 0.8 mi
5. Slight **left** at **Ramona St** 0.4 mi
6. Slight **right** at **Dye Rd** 1.8 mi
7. Continue on **Highland Valley Rd** 2.3 mi
8. Turn **left** to stay on **Highland Valley Rd** 1.1 mi
9. Turn **right** to stay on **Highland Valley Rd** 2.5 mi
10. Slight **left** at **Eagles Crest Rd** 1.5 mi
11. Turn **left** at **Stage Coach Rd** 1.8 mi
12. Turn **left** at **Old Coach Way** 0.2 mi
13. Turn **right** at **Old Coach Dr** 0.3 mi
14. Turn **right** at **Heritage Dr** 0.2 mi

Arrive at 18781 Heritage













SDP Progressive Dinner Run 2009

Saturday, July 25th

We will depart from the Lewis residence at around 8:30, to head for our final destination in Rancho Santa Fe, at the home of Marie. We should arrive at approximately 9:00. This location is also a gated community ("Senterra"), this time be prepared to use the gate code, # 2451 (1st Gate). There will be signs and or boys directing. Her phone number is 619-890-6306 and my cell is 760-484-2460. Let me know if you need more info. Rick

14308 Via Baroda San Diego, CA 9213

From the Lewis's place, use the following directions:

1. Head **southeast** on **Heritage Dr** toward **Augusta Ct**  0.2 mi
2. Turn **left** at **Old Coach Dr**  0.9 mi
3. Turn **right** at **Old Coach Rd**  1.4 mi
4. Turn **right** at **Espola Rd**  1.5 mi
5. Continue on **Rancho Bernardo Rd**  4.2 mi
6. Turn **right** at **Camino del Norte**  0.2 mi
7. Continue on **Camino del Sur**  3.3 mi
8. Turn **right** at **San Dieguito Rd**  4.4 mi
9. Turn **left** at **Derby Farms Rd**  0.2 mi
10. Turn **left** at **Vista del Dios**  0.1 mi
11. Turn **left** at **Avenida Palizada**  325 ft
12. Turn **left** at **Via Baroda**  328 ft

Arrive at 14308 Via Baroda